MOVE ILLINOIS **Central Tri-State Tollway (I-294)** The Illinois Tollway DRIVING THE FUTURE July 23, 2015

Agenda



- Central Tri-State Tollway (I-294) Project overview
- Project timeline
- Central Tri-State Corridor Planning Council
- Overview of key contracts
- Next steps

Central Tri-State Project Limits and Scope

- Project limits
 - 22.3 miles 95th Street to Balmoral Avenue
- Central Tri-State reconstruction in *Move Illinois* Program
 - Budgeted \$1.7 billion
 - Scheduled from 2020 to 2022

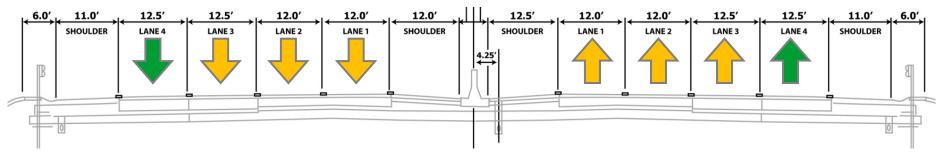




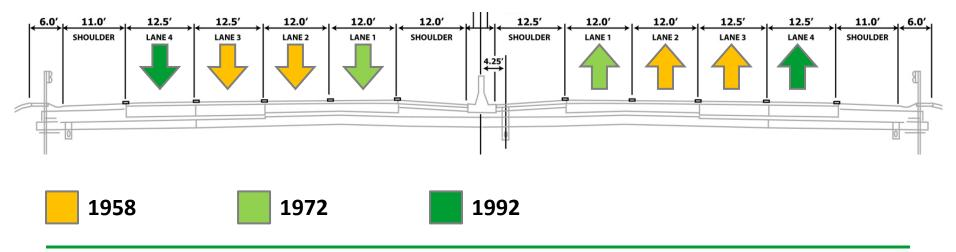
Existing Conditions



Balmoral Avenue to I-55



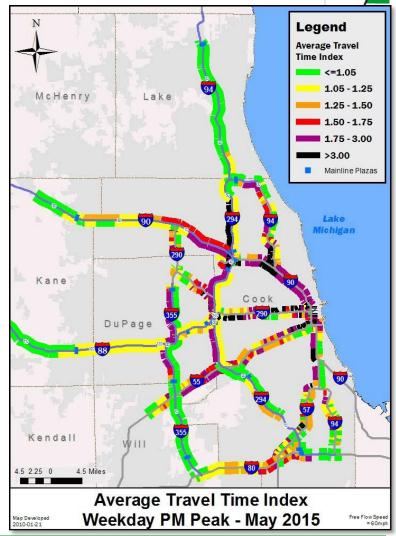
I-55 to 95th Street





Existing Conditions – Traffic

- 95th Street to O'Hare International Airport
 - 2014 average annual daily traffic is highest on Tollway system (from 120,000 to 200,000)
- 45 percent of systemwide toll revenue generated by Tri-State
 - 19 percent generated by Central Tri-State Tollway
- Central Tri-State experiences more congestion by lane mile than any other segment of the system





Explore roadway improvements

- Reconstruct in-kind
- Potential widening
- Consider active traffic management (ATM) similar to Jane
 Addams Memorial Tollway (I-90) eastern segment
- Assess transit market and options similar to I-90
- Optimize long-term solution for Mile Long and Burlington Northern Santa Fe (BNSF) Bridges
- Evaluate interchange improvements at multiple locations
- Consider additional truck parking and other freight strategies

Project Timeline



Corridor Planning Council Overview

- Define broader corridor vision and regional role of I-294
- Identify local issues, concerns and opportunities
- Address general topics of concern
- Build consensus among key stakeholders
- Recommend long-term transportation solution
- Assist in developing guiding principles for project development and implementation
- Establish working group to focus on environment and sustainability
- Final report to the Board anticipated late 2015/early 2016



Corridor Planning Council Members

- Bedford Park-Clearing Industrial Association
- Burlington Northern Santa Fe Railroad
- Chicago Metropolitan Agency for Planning
- Choose DuPage
- City of Chicago Department of Aviation
- Cook County Department of Transportation and Highways
- DuPage County Department of Transportation
- DuPage Mayors and Managers Conference
- Forest Preserve District of Cook County
- GOA Regional Business Association
- Illinois Chamber of Commerce Infrastructure Council
- Illinois Department of Commerce and Economic Opportunity
- Illinois Department of Transportation
- Illinois State Freight Advisory Committee
- Illinois Tollway

- Illinois Trucking Association
- Metropolitan Planning Council
- Metropolitan Water Reclamation District of Greater Chicago
- Mid-West Truckers Association
- Northwest Municipal Conference
- Pace Suburban Bus
- Regional Transportation Authority
- **South Suburban Mayors and Managers Association**
- **Southwest Conference of Mayors**
- West Central Municipal Conference, Central Representative
- West Central Municipal Conference, North Central Representative
- West Suburban Chamber of Commerce and Industry
- World Business Chicago (Supply Chain Innovation Network of Chicago)
- Union Pacific Railroad



Today's Key Contracts

- Two planning study and design contracts for major bridge projects
 - Mile-Long Bridge
 - Burlington Northern
 Santa Fe (BNSF)
 Railroad

Two master plan contracts

- Reconstruction from 95th Street to Cermak Road
- Reconstruction from Cermak Road to Balmoral Avenue
 - Contract includes design corridor management services

Next Steps



- Approve key professional services contracts
- Anticipate first meeting of Corridor Planning Council in August



THANK YOU

